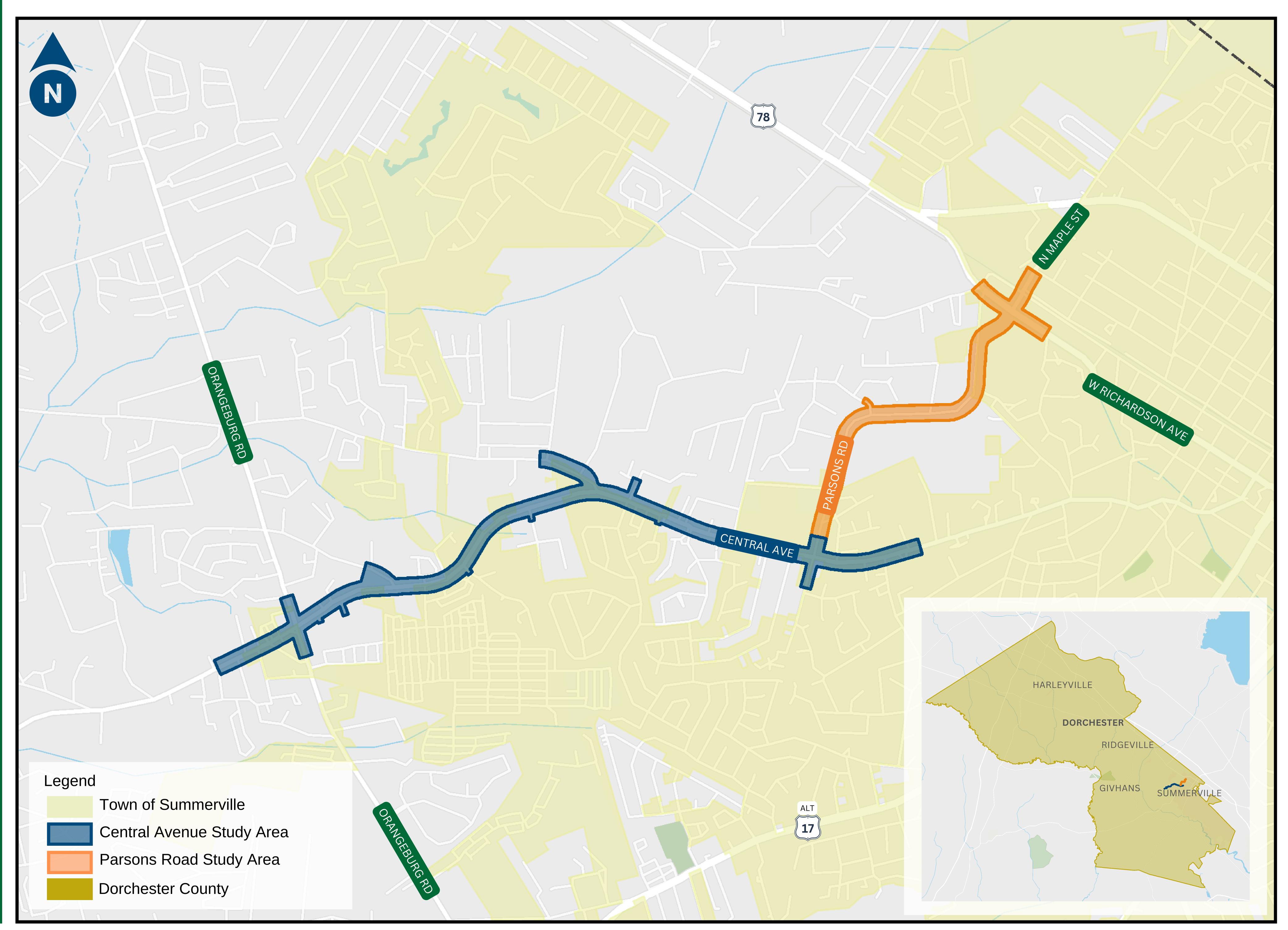
Central Ave & Parsons Rd Improvements Project Location Map





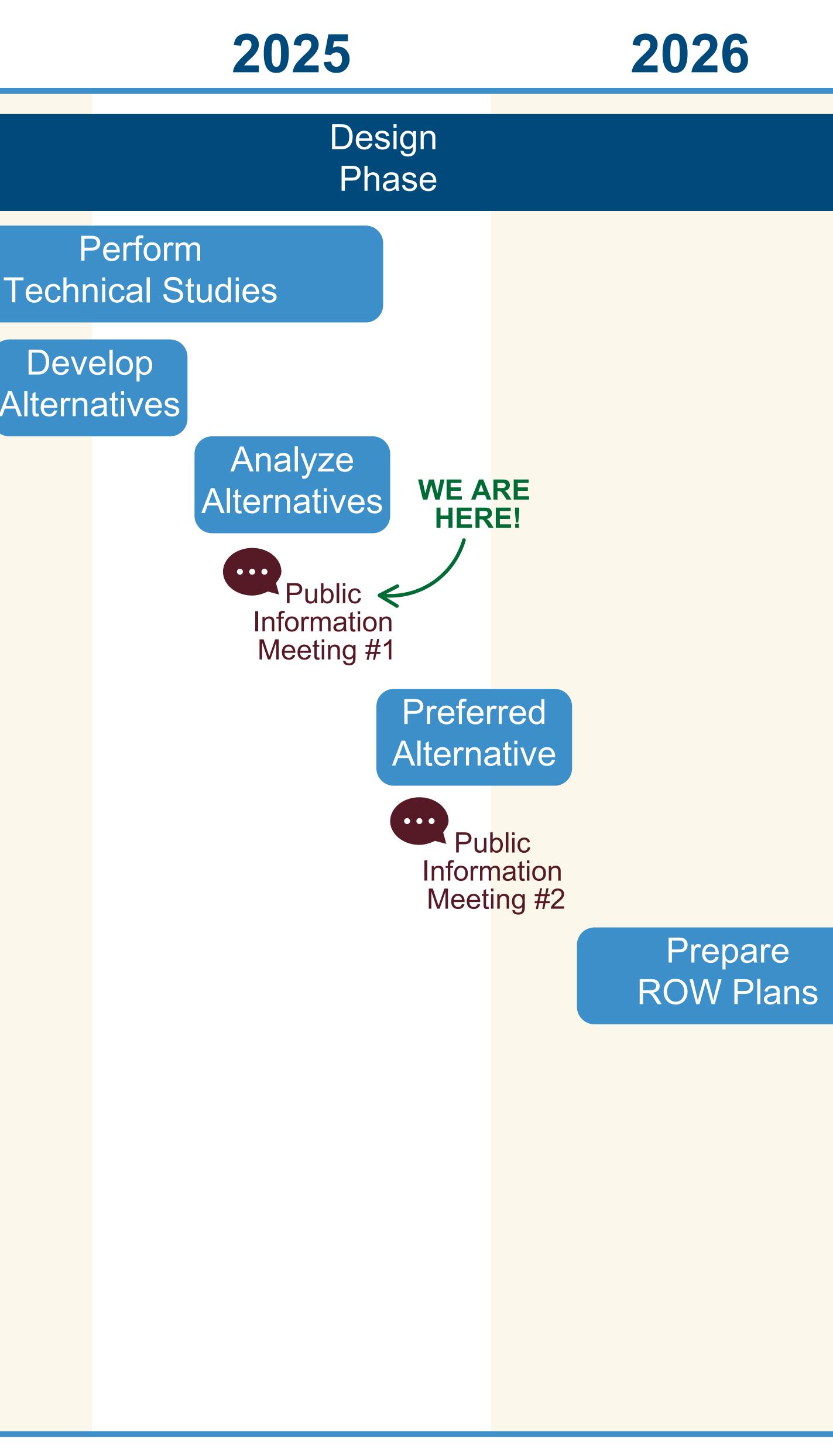
Our Path to Progress

Central Ave Improvements **Project Development Process & Schedule**

2024




Develop Alternatives







2027







Our Path to Progress Dorchester County Transportation Sales Tax Program







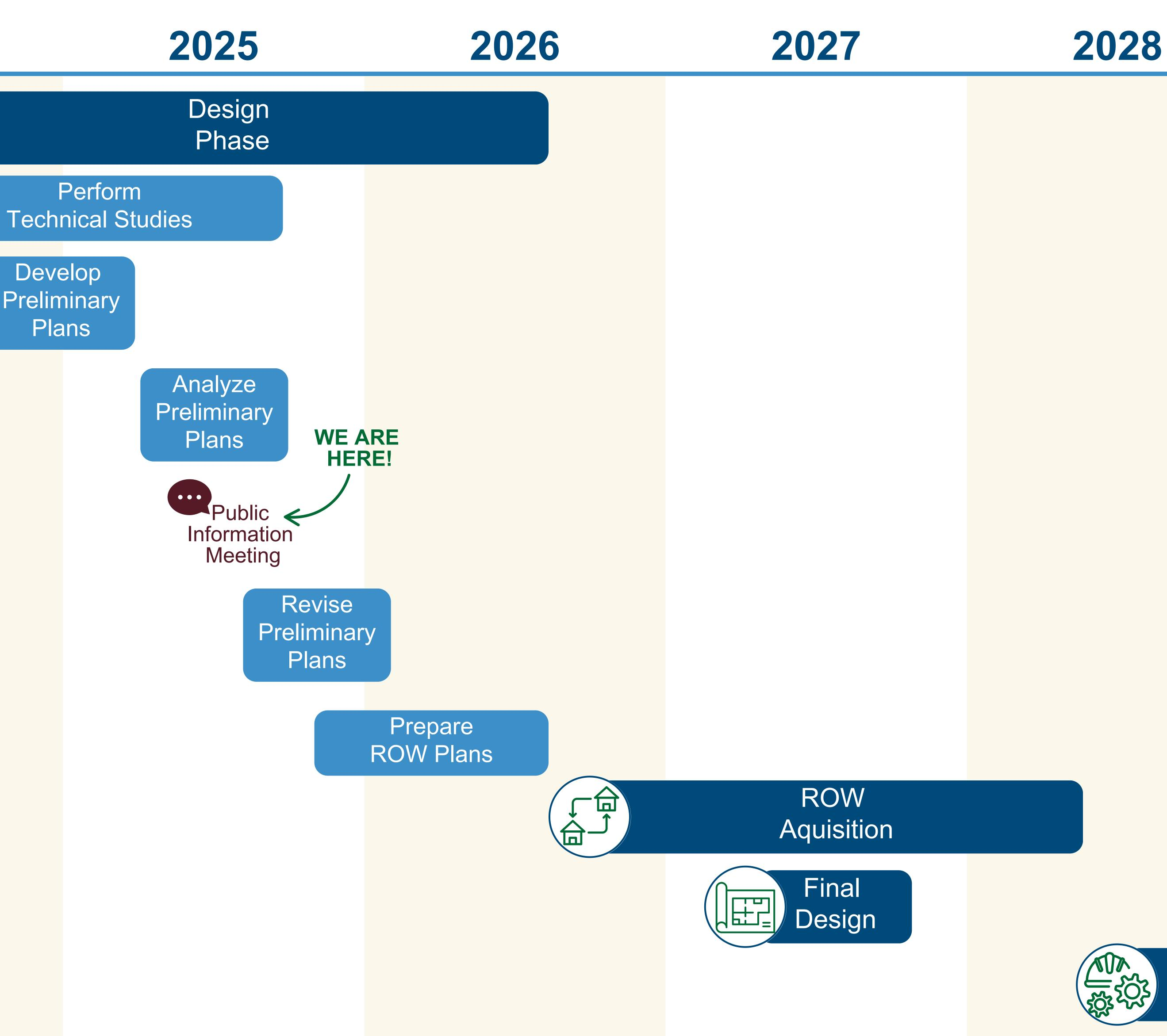
*As of June 2025

Parsons Rd Improvements **Project Development Process & Schedule**

2024



Develop Preliminary Plans







Our Path to Progress Dorchester County Transportation Sales Tax Program





*As of June 2025

Central Ave Improvements **Project Overview**

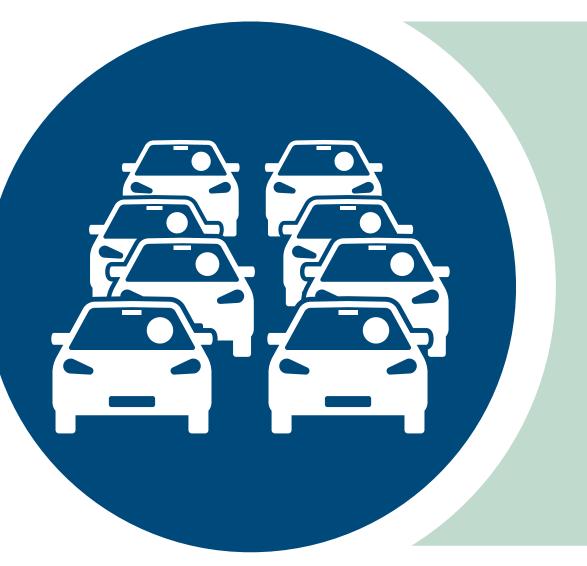
bicycle and pedestrian

Alternative 1 3-Lanes from Orangeburg Rd to W Butternut Rd & 5-Lanes from W Butternut Rd to Parsons Rd.

Alternative 2 5-Lanes from Orangeburg Rd to Parsons Rd.

The Central Ave Project includes the widening of Central Ave to reduce traffic congestion, improve safety, and provide accommodations. The following designs are being evaluated:





REDUCE TRAFFIC CONGESTION

The Central Ave corridor currently experiences good to fair traffic conditions with some delays. However, future traffic projections indicate poor conditions with significant to extreme delays.



IMPROVE SAFETY averages.



ACCOMODATE BICYCLISTS AND PEDESTRIANS

The project will include a shared use path and sidewalk for accommodating bicyclists and pedestrians.

Our Path to Progress Dorchester County Transportation Sales Tax Program

The Central Ave corridor has a higher crash rate than the County and state crash rate

Parsons Rd Improvements **Project Overview**

Parsons Rd to 3-lanes from Central Ave to W Richardson Ave to accommodations.

The Parsons Rd Project includes the widening of reduce traffic congestion, improve safety, and provide bicycle and pedestrian





REDUCE TRAFFIC CONGESTION

The Parsons Rd corridor currently experiences fair to unfavorable traffic conditions with some delays and congestion. However, future traffic projections indicate poor conditions with significant to extreme delays.



IMPROVE SAFETY



ACCOMODATE BICYCLISTS AND PEDESTRIANS

The project will include a shared use path and sidewalk for accommodating bicyclists and pedestrians.

Our Path to Progress Dorchester County Transportation Sales Tax Program

The Parsons Rd corridor has a higher crash rate than the state crash rate average.